

SIP-adus FOT

Takahiko Uchimura
SIP-adus International Cooperation Working Group







- ♦ SIP, SIP-adus
- Development Structure
- Government Structure
- **♦** Technologies for Automated Driving
- Development Focus Areas
- FOT from FY2017
- SIP-adus Workshop



SIP Structure.



Governing Board

CSTI

Program Director



11 Programs

Promoting committee

- Program Director (Chair)
- **Related Ministries**
- Management agencies
- Experts from academia and public sector

Management Agency **Funding Agencies**

Research Organizations

- Universities
- Private companies
- Research institutes, etc.





Cross-Ministerial Strategic Innovation Promotion Program

"SIP- adus"

- Mobility Bringing Everyone a Smile -
- Innovation of Automated Driving for Universal Services





SSIP Development Structure Development Structure

Three WGs under SIP-adus

Promoting Committee

Large Scale FOT TF

System Implementation WG

◆Technology development

Next Generation Urban Transportation WG

◆Development and Deployment of NGUT

International Cooperation WG

- ◆Communication and Cooperation
- ◆Social acceptance

Dynamic Map Structuring TF

HMITF



Sir Government Structure Government Structure

Governments under SIP-adus Project

Cabinet Secretariat IT Strategic Headquarters

Cabinet Office Council for Science, **Technology and Innovation**

National Police Agency (NPA)

Road Traffic Safety

Ministry of Internal Affairs and Communications (MIC)

Communication **Technology**

Ministry of **Economy, Trade** and Industry (METI)

Economy and Industry

Ministry of Land, Infrastructure. Transportation and Tourism (MLIT)

> **Road Bureau** Road and Infrastructure

Road **Transport Bureau Standards**



Technologies for Automated Driving Systems - The

R&D in Cooperative area with Industry, Academia and Government



Important Technologies

- Self-position estimation
- Neighboring environmental recognition

ITS Predictive Information

Dynamic Map

High Definition 3D Map

Onboard Sensors



Basic Tech. Security, Simulation, Database, etc.

In red : Area of Cooperation ⇒ Main Area of SIP-adus



SIP Development Activities Development Activities

20 to 30 projects per year

Promoting Committee

System Implementation WG

Next Generation Urban Transportation WG

International **Cooperation WG**




> FY 2014 : \$25 M

> FY 2015 : \$23 M

> FY 2016 : \$26 M

> FY 2017: \$33 M







Development to FOT

FY2014

FY2015

FY2016

FY2017

FY2018

- **♦ Development Structure**
- ♦R & D Themes

Promoting Committee

System Implementation WG

Next Generation Transport WG

International Cooperation WG

- **♦**Integrated into five major Topics
- 1. Dynamic Map



- 2.Cyber Security
- 3.HMI
- 4. Pedestrian Accident Reduction
- 5.Next Generation **Transport**





♦Large Scale Field **Operational Test**



Enhance Research and Technology Development



Evaluate from various viewpoints



Evaluate practical use



International cooperation and harmonization

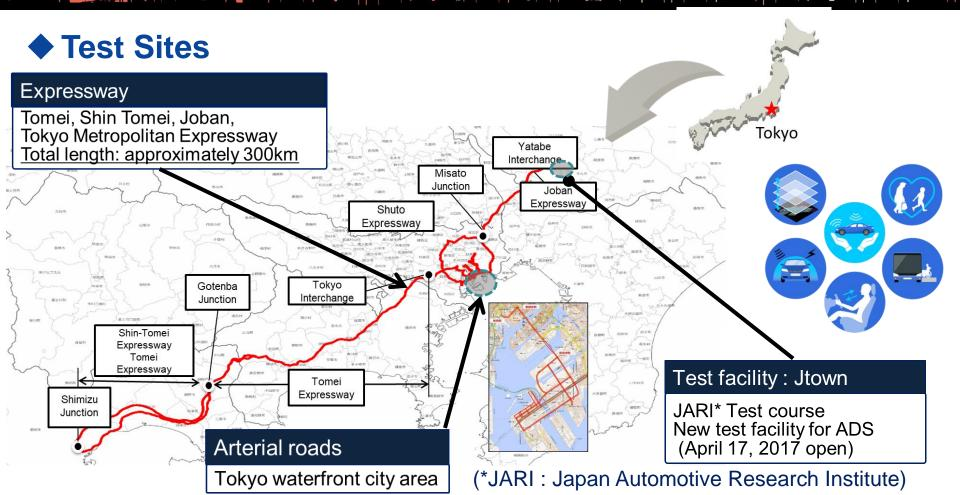


Social acceptability

Deployment



Field Operational Tests (FOT)

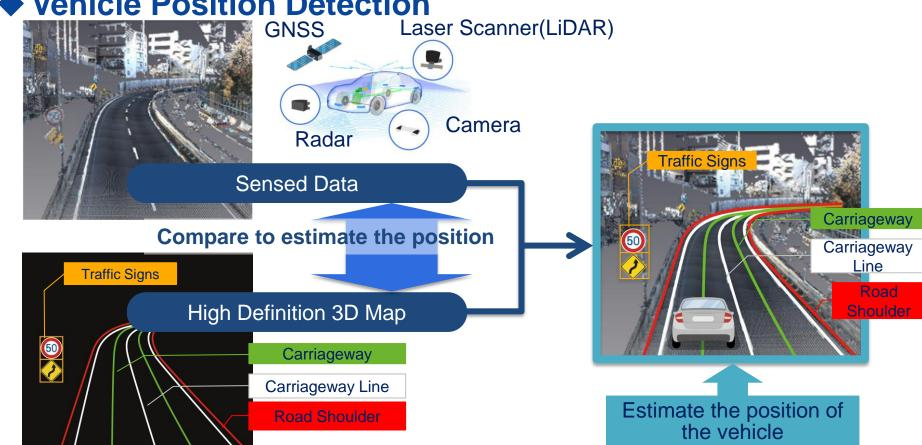


SIP Dynamic Map





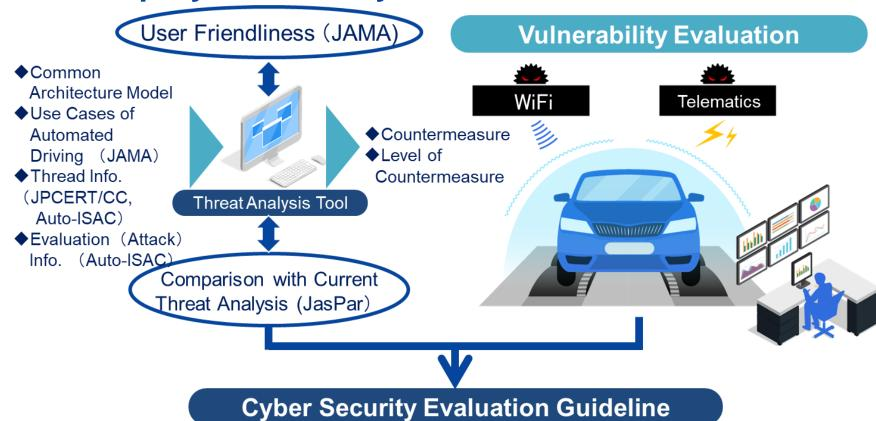
▶ Vehicle Position Detection





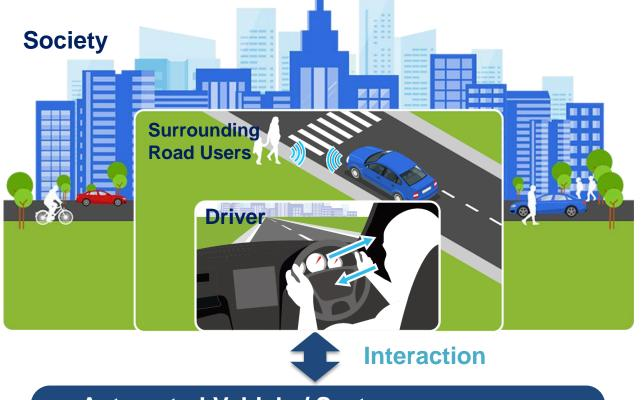
SIP Cyber Security Company of the Co

Develop Cyber Security Evaluation Guideline



Ssip Human Machine Interface

Research on 3 interactions between AV/System and Human

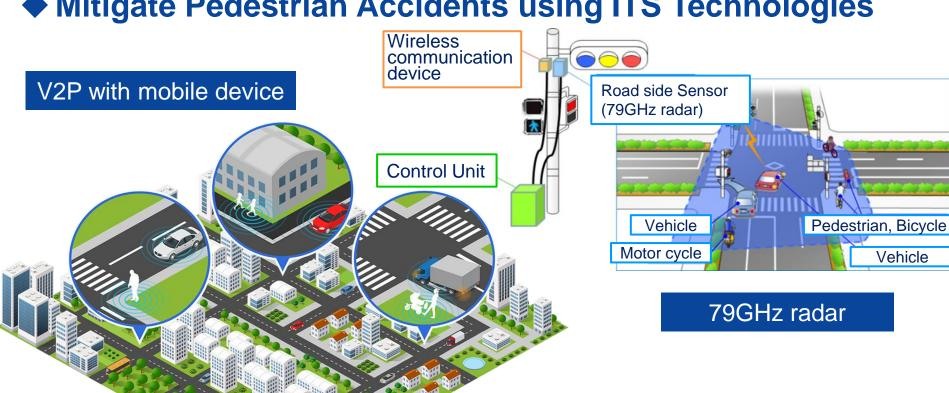


Automated Vehicle / System

Levels 2,3,4 and 5



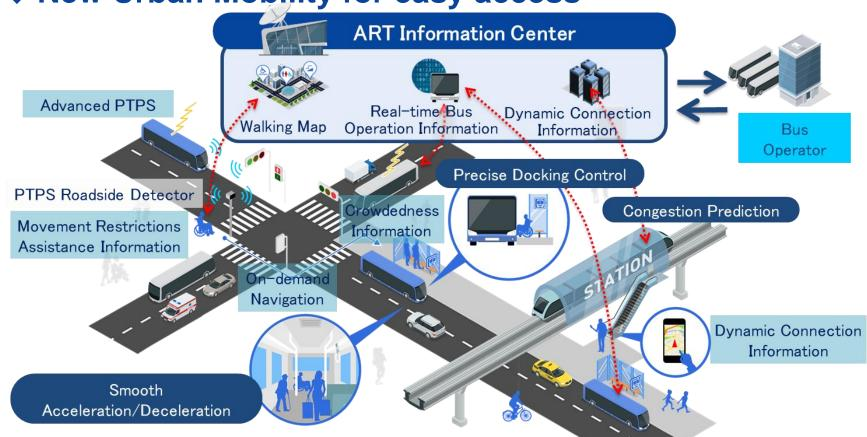
Mitigate Pedestrian Accidents using ITS Technologies





SIP Next Generation Transport

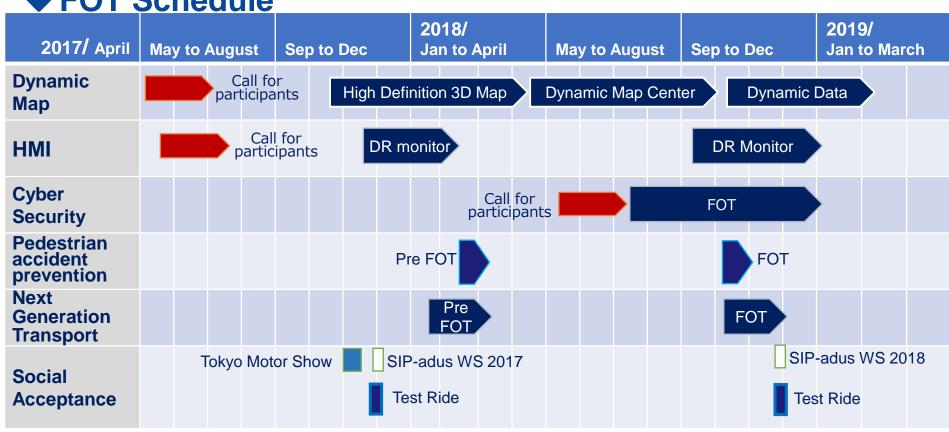
New Urban Mobility for easy access





SSIP Technologies for Automated Driving Systems 1





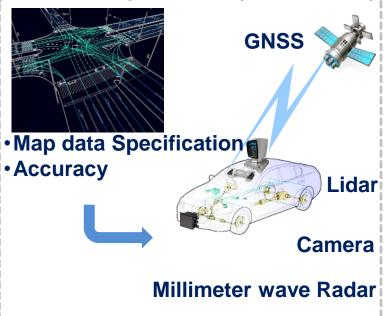


Sur Field Operational Test

Dynamic Map Evaluation

- Validate 3D high-resolution digital map data
- Validate data collection and distribution method

Verify the utility of semi dynamic information



Data Update Distribution



Utility of semi dynamic information

Traffic control Congestion Construction **Dropping etc.**


Dynamic Map Center

- Public Information
- Semi dynamic **Information to Dynamic** map via I2V



SIP Field Operational Test

Dynamic Map Evaluation



Provides Dynamic Map Provide Feedbacks



Prepare own test vehicles

International SIP-adus Large-scale FOT

Wide Area





























名古屋大学 NAGOYA UNIVERSITY













Workshop on Connected and Automated Driving System



http://www.sip-adus.jp/evt/workshop2017/



SIP-adus Workshop 2017 Program

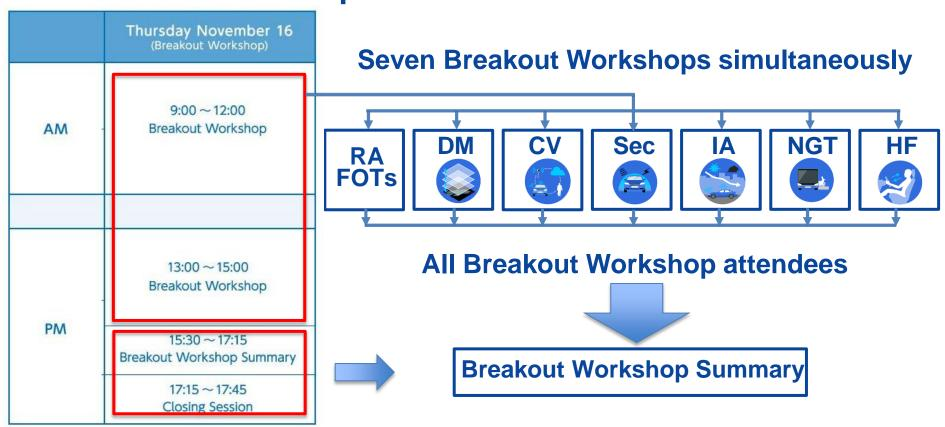
♦ Plenary Sessions and Workshop

	Tuesday November 14	Wednesday November 15	Thursday November 16 (Breakout Workshop)
AM	9:00 ~ 10:00 Opening Session	9:00 ~ 10:30 SIP-adus Report Session	9:00 ~ 12:00 Breakout Workshop
	10:00 ~ 12:40 Regional Activities and FOTs	10:45 ~ 12:30 Impact Assessment	
	Poster	Session	
PM	13:40 ~ 14:50 Dynamic Map	13:30 ~ 15:15 Next Generation Transport 15:30 ~ 18:00 Human Factors	13:00 ~ 15:00 Breakout Workshop
	15:00 ~ 16:40 Connected Vehicles		
	16:55 ~ 18:45 Security		15:30 ~ 17:15 Breakout Workshop Summary
	Preparatory Meeting for Breakout Workshop		17:15 ~ 17:45 Closing Session



SIP-adus Workshop 2017 Program

Breakout Workshop





Speakers for SIP-adus Workshop 2017

- Opening Session
- **♦** Regional Activities and FOTs
- **Dynamic Map**
- **S**Connected Vehicles
- Security
 - **♦ SIP-adus Report Session**
- Impact Assessment
- Next Generation Transport
- **Human Factors**



















Speakers for SIP-adus Workshop 2017

Regional Activities and FOTs

- Status of each region
- FOT in each region
- Issues of FOTs
- International Cooperation to enhance deployment
- Guidance, Guidelines, Policies, Regulations, Harmonization, Standard, Ethics, etc.



Moderator

Sweden



VW/Pegasus/Germany



Roadworthiness/Spain



Renault/France



Aurora/Finland



Australia



Platooning/Netherlands



