

ADASIS and SENSORIS

Jean-Charles Pandazis, ERTICO - ITS Europe

SIP-adus workshop, dynamic map (DM) session

Tokyo, 11 November 2020 (online meeting)


Content

- ERTICO in two words
- Innovation platforms for Smart Mobility deployment
- Update on ADASIS
- Update on SENSORIS




ERTICO is bringing together 8 mobility sectors to make **mobility cleaner, safer and more efficient.**

Online, 11/11/2020





Users



ERTICO Partners



@ERTICO | ERTICO.COM





CONNECTED AND AUTOMATED DRIVING

Accelerating automation and connectivity for safer and smarter mobility



CLEAN MOBILITY

Reducing environmental impact



URBAN MOBILITY

Delivering seamless mobility for all



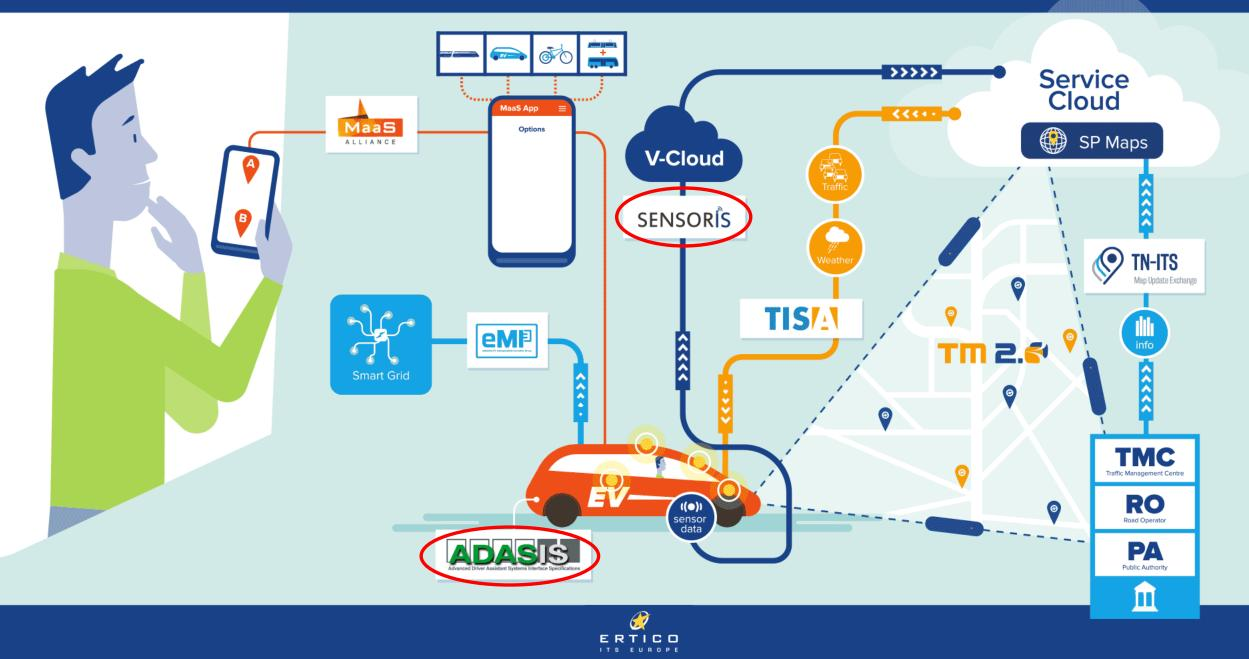
TRANSPORT AND LOGISTICS

Creating the digital infrastructure for freight transport and logistics operations



@ERTICO | ERTICO.COM

SMART MOBILITY DEPLOYMENT BY ERTICO PARTNERSHIP



Update on ADASIS activities towards autonomous driving Quick overview



- Initiated by Navtech, Constituted 2002 by ERTICO industrial partners
- ADASIS v1 in 2005, tested & validated in EU project MAPS&ADAS until 2007
- ADASIS v2 in 2010 enabled first predictive applications on the road in 2012
- Since May 2018 is a Non-Profit International Association
- End 2018 ADASIS v3.1 is released internally to enable Automated Driving, public release 10/2020
- End 2020: ADASIS v3.2 to be released internally
- Reference implementation developed and available for ADASIS members only

ADASIS horizon addresses all major future mobility trends: connected, electrified and automated



@ERTICO | ERTICO.COM

ADAS MAP

ADAS INTERFACE

ADAS APPLICATIONS

ADASIS AISBL membership (58)



Vehicle manufacturers (12)	ADAS manufacturers (16)	Navigation system manufacturers (17)	Map & data providers (13)
BMW	Aptiv (former Delphi)	AISIN AW	AutoNavi (Alibaba Group)
Daimler	Continental Automotive	ALPINE ELECTRONICS	Baidu
Ford Forschungszentrum Aachen	CTAG	Banma Network Technology	DeepMap (2020)
Honda	DENSO	Bosch SoftTec	eMapgo
Hyundai Mnsoft	Elektrobit Automotive	CarLink Software Co.	Heading Data Intelligence (2020)
Nissan Motor Co.	Hitachi Automotive Systems	EnGis	HERE
Opel Automobile	Huawei	Garmin	Kuandeng
Renault	Huizhou Desay SV Automotive	Harman/Becker Automotive	MOMENTA
Toyota Motor Europe	IVIS Inc (2019)	LG Electronics	NavInfo
Volkswagen	Knorr-Bremse	Mappers Co.	Tencent
Volvo Car	MAGNA	Mitsubishi Electric Automotive	TomTom
Volvo Group Trucks Technology	Mando (2020)	MXNavi	Ways 1
	Valeo Comfort and Driving Assistance	Neusoft	Zenrin
	Visteon	NNG	
	Zenuity	Panasonic Automotive	
	ZF	TeleNav	
10 Japanese members		Veoneer (Autoliv)	
New members in 2020			

Examples: Product applications based on ADASIS

Advanced Driver Assistant Applications

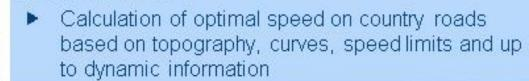
Driver assistance

- Display of dynamic speed signs.
- Warning for end of traffic jam tailback
- Hazard spot warning (e.g. slippery road)

(Hybrid) Electric vehicles

- Precise range estimation for electric vehicles
- Battery management for (hybrid) electric vehicles.
- Driving strategy for hybrid vehicles

Intelligent ACC





Highly automated driving

- Detailed lane model
- Provision of 3D objects for localization
- NDS Auto Drive & ADASIS V3 support

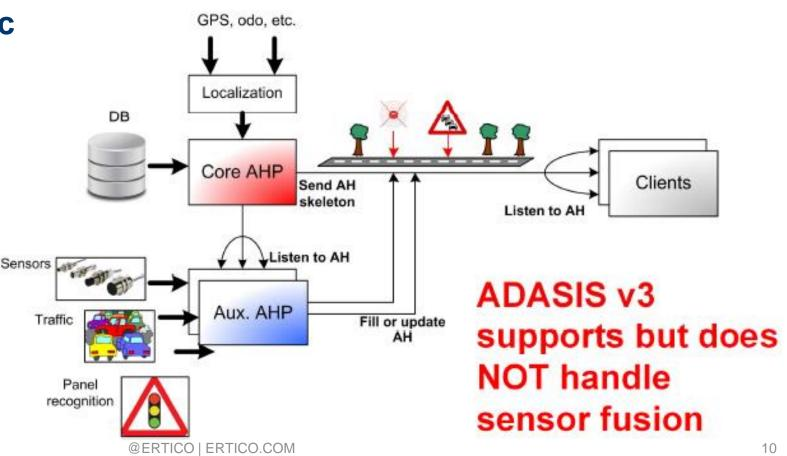
v3 architecture



ADASIS v3 supports progressive development of future autonomous vehicles ADASIS v3 brings flexibility thanks to **multiple AH providers architecture**

ADASIS v3 must be **agnostic** about automated vehicle architecture

ADASIS v3 brings flexibility thanks to multiple AH providers architecture



What is new in v3?



New features part of v3.2:

- Extended list of traffic signs (from NDS 2.5.3) in v3.2 reference document
- Special traffic light profile:
 - describing 3D object
 - including road attribute + including light phases (worldwide)
- Localization objects: obstacles, traffic sign face
- Connecting paths: bring network description into ADASIS v3 model (car centric)
- Fully defined Application API
- Finalised, robust and really good specification document

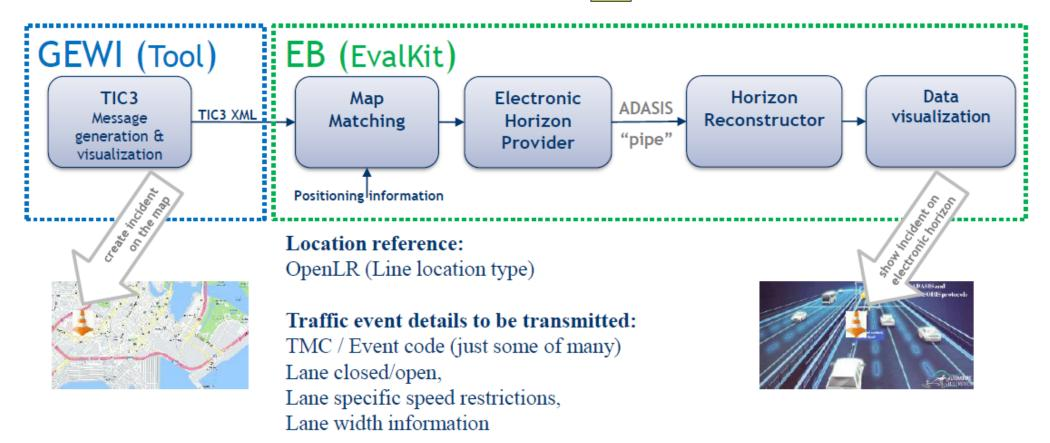
v3.2 ready to be used by autonomous-driving-software developers

Liaison activities



ITS World Congresses (Singapore October 2019):

ADASIS stand + demo on TISA stand



Liaison activities



ITS World Congresses (Singapore October 2019):

- ADASIS stand + demo on TISA stand
- Organisation of a Special Interest Session: "Challenge of integrating Automated Vehicles into the digital infrastructure"

ADASIS meeting in Japan in November 2019:

- Initiate cooperation with ITS Japan & presentation to Japanese industry
- participation to SIP-adus conference and workshop

SIP-adus FOT

- Cooperation letter signed for the use of ADASIS v3.x
- ADASIS v3.1.0 delivered + by end 2020 v3.2 will be delivered (when ready)

Specification - Roll out plan



- ADASIS v3.1.0 public release 10/2020
- ADASIS v3.2.0
 - internal review phase until end 11/2020
 - internal release planned 12/2020
 - public release planned 12/2021
 - **Reference implementation update to v3.2 (ADASIS members only)**
 - Next updates plan to contain in priority:
 - Low-Level Protocol implementation (to be part of v3.3), e.g. serialisation using Ethernet

SENSOR ingestion Interface Specification

Automated vehicles need to be connected, have access to and share data with other vehicles and infrastructure.

SENSORIS specify the interface for exchanging information between in-vehicle sensors and dedicated cloud as well as between clouds

Main steps:

- 06/2015: First specifications released by HERE
- 06/2016: SENSORIS platform created & coordinated by ERTICO with major industrial stakeholders
- 12/2017: First draft of new specifications ready
- 06/2018: v1.1.0 specifications as de-facto industrial standard (public release July 2019)
- 06/2019: Request channel specification released internally (public release July 2020)
- 2020: start discussion with CEN/ISO



Connected car Connected car Connected car Connected car Connected car Connected car Map & Services Intelligent car

Sensor data

SENSORIS

Cloud

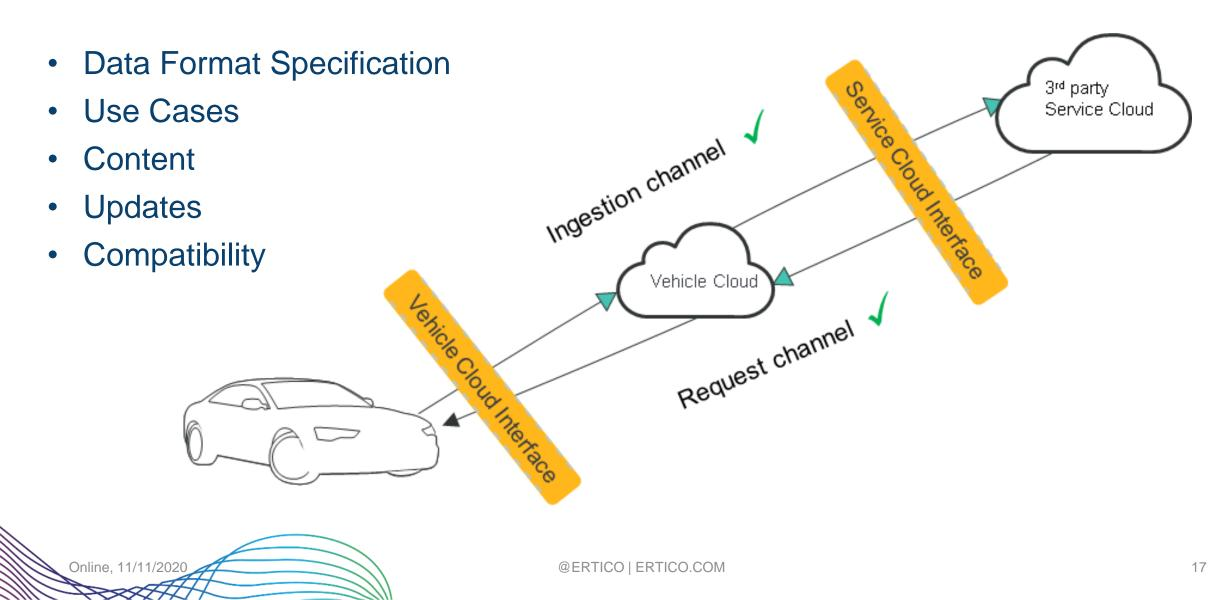


ADAS manufacturers (9)	AISIN AW	Navigation System Suppliers (9)	Elektrobit Automotive GmbH
	Continental Automotive GmbH		EnGis Technologies
	DENSO		Hyundai Mnsoft
	Huawei		Mappers Co.
	LG Electronics		MXNavi
	Robert Bosch Car Multimedia GmbH		Neusoft
	Knorr-Bremse		NNG
	Valeo Comfort and Driving Assistance		PIONEER Co.
	ZF		Telenav
Vehicle manufacturers (6)	Audi	Location content & Service providers (8)	AutoNavi Software Co. Ltd.
	BMW AG		Baidu
	Daimler AG		HERE Global B.V.
	Nissan		Kuandeng
	Renault SA (New 2020)		NavInfo Co.Ltd.
	Volvo Car		TomTom International B.V.
			U1GIS Co. Ltd. (New 2020)
Telecom & Cloud Infrasrtucture Providers (3)	IBM		Zenrin
	Tencent		
	Ways 1 Inc		
Other (2)	CTAG		5 japanese members
	ICCS		New in 2020





SENSORIS in a nutshell





SENSORIS status

- New Release
 - V1.2.0 released internally (June 2020) including 9 change requests

Public Release

- V1.1.1 released externally (July 2020) including 4 change requests with relevant bug fixes
- License CC BY-ND 4.0
- Link to the release: HERE

• 3 Change Requests in Progress in Implementation review

• New vehicle status information (screen wiper, e-call, vehicle light)



@ERTICO | ERTICO.COM

SENSORÍS

SENSORÍS

SENSORIS Interface Architecture

SENSORIS Innovation Platform hosted by ERTICO - ITS Europe Version 1.1.1

SENSORIS Interface Architecture SENSORIS Innovation Platform hosted by ERTICO - ITS Europe

SENSOR

SENSORIS status

Organisation

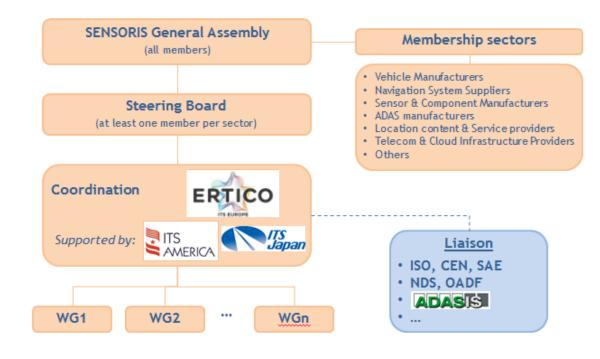
- New Steering Board elected with 8 members
- New SB co-chairmen elected
 - Christian HEYNE from HERE Technology
 - Andras CSEPINSZKY from NNG
- New Task Forces created
- Liaisons contacts
 - CEN and ISO

Online, 11/11/2020

- OADF and its member organisations
- Industry consortia de-facto standards

Contribution to European initiatives data

- European Data Task Force
- Futur EU regulation on Data Access





for road



Next steps

- Preparing v2 release (probably 2021)
 - New major release planned
- Looking towards an international standardization of SENSORIS
 - CEN TC278 and ISO TC204 are in the loop NWIP created for CEN
 - Other organisations may be also relevant for SENSORIS
- Driving towards harmonization across data standards
 - Question: Should this be a OADF thing?
 - Answer: if it is related to maps for connected and automated driving then: yes





Innovation for tomorrow's journey.

ertico.com @ertico